

## Carbon Dynamics in Peatland Forests «Ditch or no ditch?»

Mg. silv. Kārlis Bičkovskis karlis.bickovskis@silava.lv



#### Agenda

- Foresty in Latvia.
- Peatlands and Peatland forestry.
- Drainage disruption what we know so far.

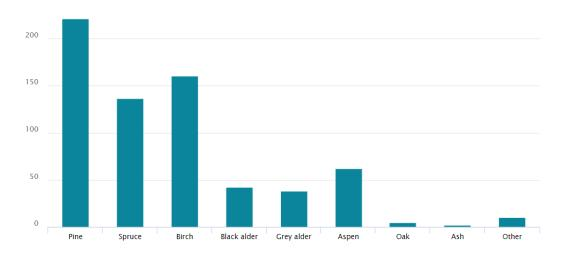


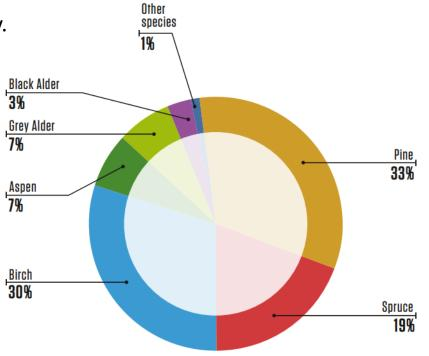
Forests in Latvia cover 3.4 million hectares - 53% of the country's territory.



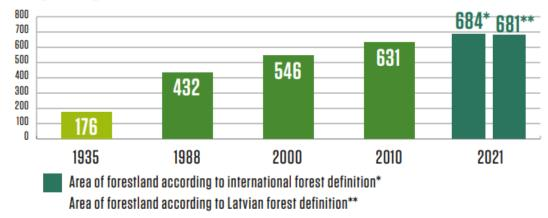
Growing stock by main tree species (million m<sup>3</sup>) 2024

≡





Total growing stock volume (Million m<sup>3</sup>)



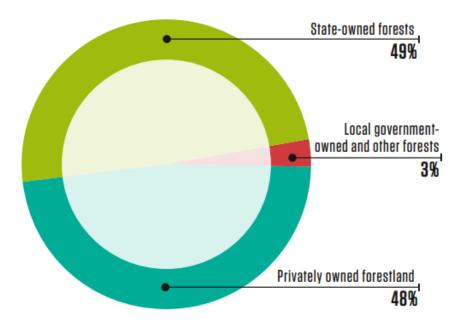
An average of approximately 11 million m<sup>3</sup> of timber have been harvested each year in Latvia's forests during the past decade.

The state owns about half of the total forest territory managed by JSC «Latvian State Forests".

The remaining forest area belongs to approximately 135,000 different forest owners, mostly private individuals.

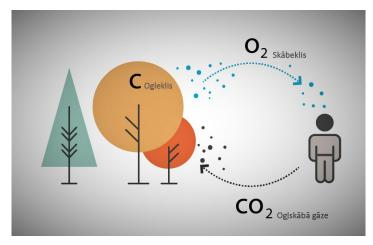
The TOP 20 largest forest owners together own more than 300 thousand forests. ha area.

Limitations on economic activity apply to 28.2% of Latvia's forests at this time, and most of this territory is owned by the state



#### The forest sector is one of the cornerstones of the national economy


Forestry, wood processing and furniture manufacturing represented 6.5% of GDP in 2021, while exports amounted to EUR 3.6 billion – 22% of all exports.



By increasing the use of wood, the amount of greenhouse gas emission is reduced, accumulating carbon dioxide and thus reducing the negative effects of climate change.




# Peatlands are lands with a naturally accumulated peat layer at their surface



For the purpose of assessing emissions, Intergovernmental Panel of Climate Change (IPCC) guidelines included the concept of peatland in the 'land with organic soil' category and identify organic soils as histosols. Because of drainage, organic soils are currently the thirdlargest emitter of GHGs in the Agriculture, Forestry and Land Use (AFOLU) sector; they emit almost one gigatonne of CO2 equivalent (CO2 -eq). Land drainege – land improvement that reduces adverse effects of climatic conditions and ensures sustainable use of natural.

Drainage system – specialized structures and devices set for the regulation of the ground water regime.





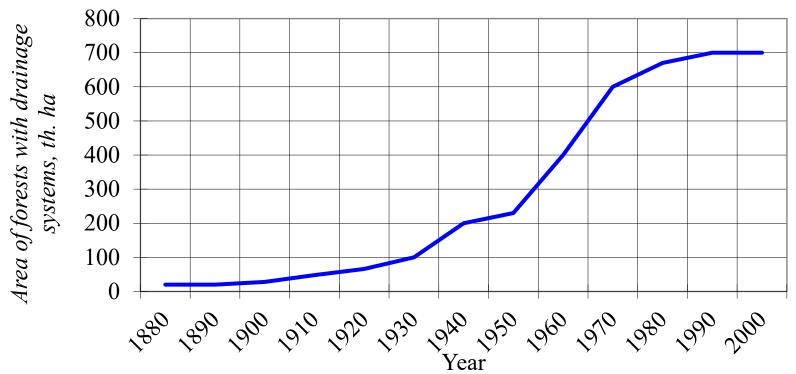
#### Forest typology in Latvia

	Mineral soil	Peat soil			
<mark>没</mark> Normal moisture regime – dry all year round	₩et, periodically waterlogged <30cm	Drained wet mineral soils <20cm	<b>≥</b> Wet, periodically waterlogged >30cm	¥ Drained wet peat soils ≥20cm	
(Cladinoso- callunosa)			(Sphagnosa)	(Cladinosa turf. mel.)	
(Vacciniosa)	(Vaccinioso- sphagnosa)	(Vacciniosa mel.)	(Caricoso- phragmitosa)	(Vacciniosa turf. mel.)	
(Myrtillosa)	-	_			
(Hylocomiosa)	Dms (Myrtilloso- sphagnosa)	(Myrtillosa mel.)	(Dryopterioso- caricosa)	(Myrtillosa turf. mel.)	
(Oxalidosa)	(Myrtilloso- polytrichosa)				
(Aegopodiosa)	(Dryopteriosa)	(Mercurialiosa mel.)	(Filipendulosa)	(Oxalidosa turf. mel.)	

Most of drainage was established during 1960 - 1990 Post 1990 – mainly renovation.

About 26% of the wet forests have been drained.

7.9% of bogs have been drained for forestry.





Peatland forestry is common in the boreal zone, but also occurs across the temperate climate zone.


Globally, approximately 12 million hectares (Mha) of peatlands have been drained for forestry (Minkkinen et al. <u>2023</u>).

This represents approximately 3% of the global peatland area (ca. 440 Mha, Yu et al. 2010).

Most of the area under peatland forest is situated in Fennoscandia and Russia, where over 10 Mha of peatlands have been drained for forestry.







- *Rewetting* describes the deliberate action of raising the water table on drained soils to re-establish water-saturated conditions.
- Restoration refers to the full reestablishment of all ecosystem functions that cannot be done directly but only be aimed at facilitating measures, such as rewetting, removal of degraded topsoil, and re-introduction of miretypical vegetation, etc.





#### What happens when drainage stops working?

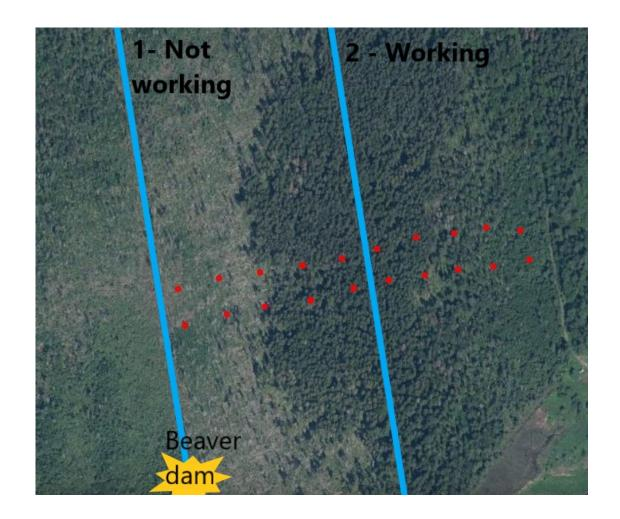






#### Research object – Ķemeri National Park

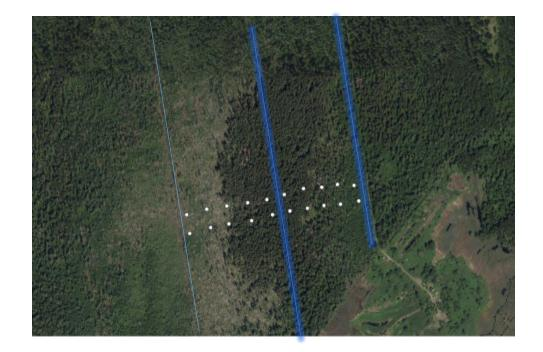
- Beavers dams cause of ditch blockage.
- No drainage maintenance -> return to pre-drained state.
- The aim of the study was to find out:
- 1. How disruption of drainage system affects the development of the forest stand.
- 2. Effect on carbon storage.

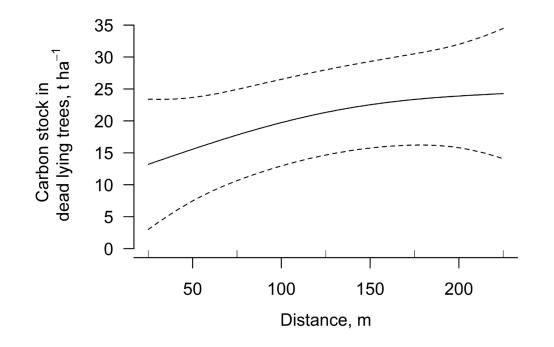


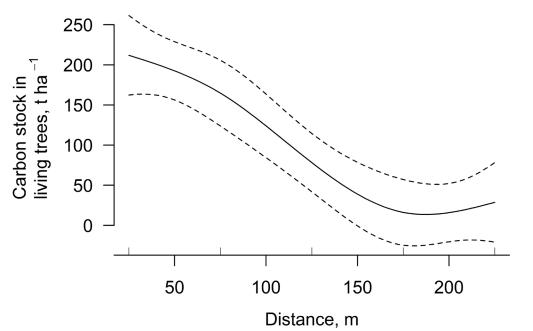
#### Effect on trees

As the distance from the working ditch increases, carbon accumulation in living trees decreases.

The working distance of the ditches is about 160 meters, which corresponds to the designed layout.





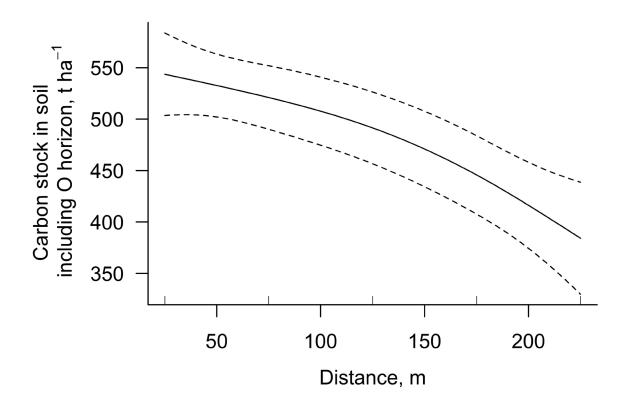


#### Carbon in soil.

The largest carbon accumulation is made up of organic soils (on average 480 t C ha<sup>-1</sup> to a depth of 0.5 m).

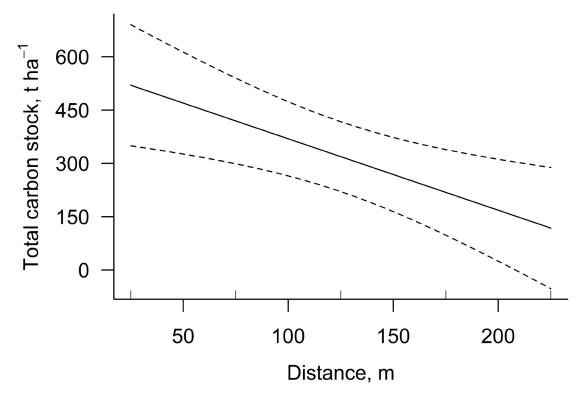


The results show that soil carbon accumulation decreases with increasing distance from the working ditch.



#### Total carbon stock







The total accumulated carbon in all pools decreases with increasing distance from the working ditch.



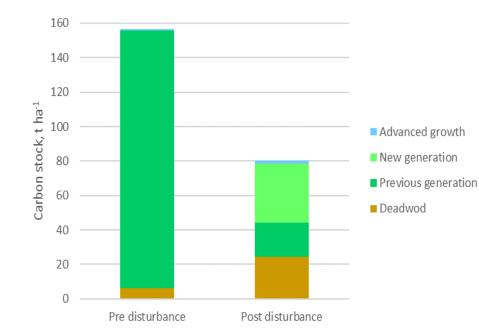
Carbon losses of 5.1 - 6.8 t C ha<sup>-1</sup> year<sup>-1</sup>

Reduction of 72% in the C stock of the previous generation of tree





		11 M 19	12	
	BRANK BAR		States.	AN LAN
			a los in	·新治- 16月
è			and and a set	本有 是他
				All and a second
			ALL CALL	
		和關係的	a series	
			a Herei	
			· · · ·	14 4
		建力制造和中		Contraction of the
				022

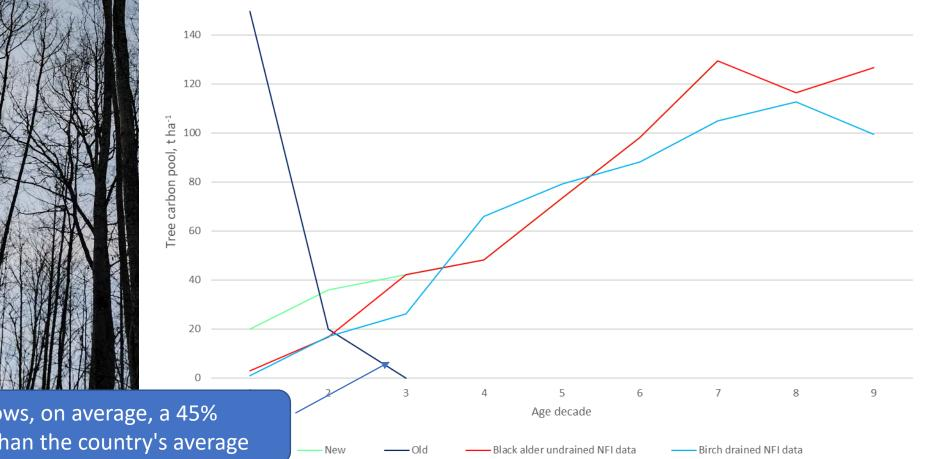


	Stand component	Dominant Species	H, m	DBH, cm	Age	Standing volume, m <sup>3</sup>	Stand density,
	component	Species				ha <sup>-1</sup>	trees ha-1
	Advanced growth	Black alder	5.7±0.2	3.02±0.2	8.6±0.7	3.6±1.8	1300±295
	New trees	Black alder	12.4±0.1	11±0.2	12,7±0.7	53.8±26.9	1330±240
	Old trees	Birch	17.1±1.7	23.7±2	84.2±6.8	44.9±19.6	75±37

Average decline of 52% in the total C stock of tree biomass in a forest stand 15 years after stand replacing disturbance.

The regenerated forest stand offsets carbon losses within the 2<sup>nd</sup> decade.

Black alder growing on wet organic soils generally exhibits higher achievable carbon stock than birch in drained conditions.



The regenerated tree cohort shows, on average, a 45% higher carbon stock at this age than the country's average

Discontinuation of the drainage system results in the collapse of the forest stand.

Stand-replacement disturbances significantly alter carbon dynamics in forest ecosystems.



Deciduous forests, reaching biological age, exhibit reduced resilience to stand replacement disturbances, leading to annual carbon losses up to 6.8 C t ha<sup>-1</sup>.

While rewetting drained areas may have benefits for certain ecosystem values, it introduces trade-offs that require careful consideration in management strategies. Rapid regeneration transforms the stand into a carbon sink, accumulating 37.4 t C ha<sup>-1</sup> after 15 years.





Further research is crucial to investigate carbon dynamics after drainage disruption, considering:

- various tree species and site types
- management intensities



### Thank you for attention!



Work carried out in Latvian State Forests project "Carbon cycle in forest ecosystem" (No 5-5.9.1\_0081\_101\_21\_87).

Acknowledgement to Nature Conservation Agency Republic of Latvia for provision of research object in territory of Kemeri National Park

